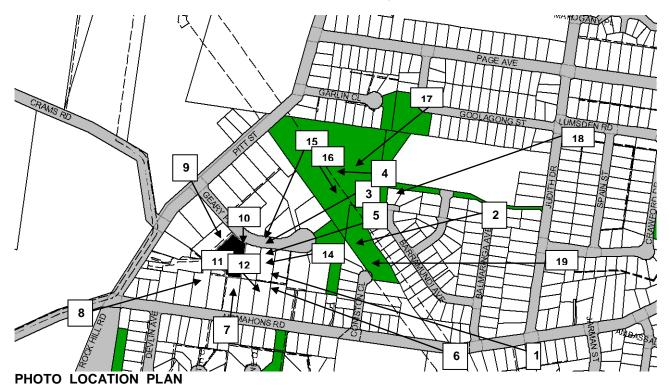
RA10/1003

ATTACHMENT D – VISUAL IMPACT existing outlook



- PHOTO 1: cnr McMahons Road and Judith Drive looking n-w-w approx. 550m from the development site;
- PHOTO 2: northern end of Balmaringa Ave looking s-w-w approximately 480m from the development site;
- PHOTO 3: western end of Drexel Park looking s-w approximately 280m from the development site;
- PHOTO 4: western end of Drexel Park looking west approximately 280m from the development site;
- PHOTO 5: northern end of Baramundi Ave looking s-w approximately 280m from the development site:
- PHOTO 6: southern side of McMahons Rd looking n-w-w approximately 430m from the development site;
- PHOTO 7: southern side of McMahons Rd looking north approximately 100m from the development site;
- PHOTO 8: cnr of McMahons & Rock Hill Roads looking north-east approx. 270m from the development site;
- PHOTO 9: western end of Geary Place looking south-east approximately 180m from the development site;
- PHOTO 10: north side of Geary Place looking south opposite and approx. 80m from the development site;
- PHOTO 11: development site on the subject land;
- PHOTO 12: from development site looking south-east;
- PHOTO 13: on-site access to the development site;
- PHOTO 14: eastern end of Geary Place looking west approx. 150 from the development site;
- PHOTO 15: from the western end of Drexel Park looking south-west approx. 250 to the development site;
- PHOTO 16: from the western end of Drexel Park looking south-east approx. 250 to the development site;
- PHOTO 17: from Goolagong Street looking south-west approx. 450 to the development site;
- PHOTO 18: cnr Goolagong St and Judith Dr looking south-west approx. 640 to the development site; and
- PHOTO 19: cnr Judith and Crawford Drives looking west approx. 550 from the development site



PHOTO 1: cnr McMahons Road and Judith Drive looking n-w-w approximately 550m from the development site - note power poles located on the northern side of McMahons Road



PHOTO 2: northern end of Balmaringa Ave looking s-w-w approximately 480m from the development site



PHOTO 3: western end of Drexel Park looking s-w approximately 280m from the development site note overhead power lines



PHOTO 4: western end of Drexel Park looking west approx. 280m from the development site note power distribution poles and lighting towers



PHOTO 5: northern end of Baramundi looking south-west approximately 280m from the development site



PHOTO 6: southern side of McMahons Rd looking n-w-w approximately 430m from the development site - note power distribution poles and power poles located on the northern side of McMahons Road



PHOTO 7: southern side of McMahons Rd looking north approximately 100m from the development site



PHOTO 8: cnr of McMahons and Rock Hill Roads looking north-east approximately 270m from the development site



PHOTO 9: western end of Geary Place looking south-east approximately 180m from the development site



PHOTO 10: northern side of Geary Place looking south opposite and approximately 80m from the development site – note concrete access driveway to the development site



PHOTO 11: development site on the subject land



PHOTO 12: from development site looking south-east note radio 2ST antenna tower located approx. 70m from the development site



PHOTO 13: on-site access to the development site



PHOTO 14: eastern end of Geary Place looking west approx. 150 to the development site



PHOTO 15: from the western end of Drexel Park looking south-west approx. 250 to the development site



PHOTO 16: from the western end of Drexel Park looking south-east approx. 250 to the development site – note power distribution poles and lighting towers



PHOTO 17: from Goolagong Street looking south-west approx. 450 to the development site



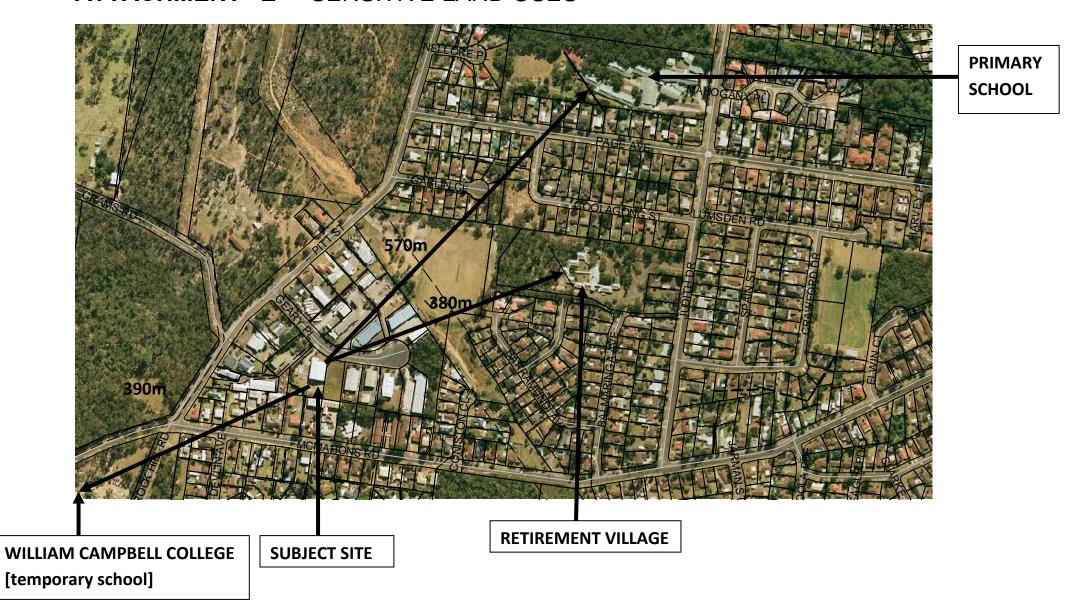
PHOTO 18: cnr Goolagong Street and Judith Dr looking south-west approx. 640 to the development site

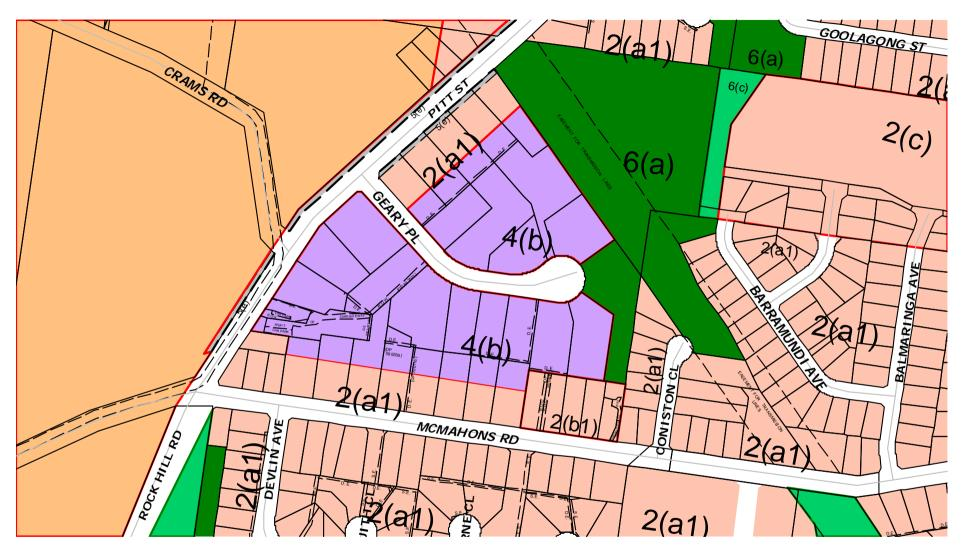


PHOTO 19: cnr Judith and Crawford Drives looking west approx. 550 from the development site

RA10/1003

ATTACHMENT "E" - SENSITIVE LAND USES





SLEP 1985 ZONING MAP